ASX Announcement

17 March 2023

ABN: 45 116 153 514 ASX: TMX

Smokebush IP Survey & Lithium Update – Clarification Announcement

Terrain Minerals Limited (ASX: TMX) (Terrain) wishes to provide a clarification to its announcement released on 17 March 2023 titled "Smokebush IP Survey & Lithium Update - Priority Gold Drill Targets Emerging".

The announcement previously released did not include some disclosures as required under the JORC reporting code. Please find attached the revised announcement incorporating the Table 1 required amendments.

This announcement has been authorised for release by the Justin Virgin Director of Terrain Minerals Limited.

Justin Virgin Executive Director

For further information, please contact:

Justin Virgin - Executive Director Email: terrain@terrainminerals.com.au Phone: +61 8 9381 5558

ASX Announcement

TERRAIN MINERALS ABN: 45 116 153 514

17 March 2023

ABN: 45 116 153 514 ASX: TMX

Smokebush IP Survey & Lithium Update

Priority Gold Drill Targets Emerging

Terrain Minerals Limited (ASX: TMX) (Terrain) is excited to provide the following update at its 100% owned Smokebush Project, located 350 kilometres north of Perth, Western Australia.

Induced Polarisation (IP) New Drill Targets Identified - Survey 70% Complete

Terrain is pleased to announce that two thirds of the IP program has now been completed by the Newexco Exploration team over the Hurley & Paradise City prospects. The initial data is ground-based gradient array IP shown in plan view or single dimension. Two drill worth gold anomalies have been identified, both hidden under cover. The first being ~400 metres long located near Hurley with the second ~600 metres long located near Paradise City and both previously unknown (refer to Diagram 1 & 2).

The Monza IP survey will commence next week along with additional work over the two identified targets. The current data helps guide the next stage of the survey being dipole-dipole IP to enable a 3D modelling for targeting purposes for which drilling permits (POW) are already granted over.

Soil Sampling Program Completed over Larin's Lane - Gold Exploration

XM Logistic has completed the close spaced Mobile Metal Ion (MMI) soil sampling program over the Larin's Lane target area with 834 sample submitted to the Company's assay lab for multi-element analysis (foot note 1). The results from this sampling program are expected within the next four weeks (refer to diagram 4).

Smokebush – Pegmatite Samples & Further Field Activities

Terrain has recently identified 20+ pegmatites which have been sampled for Lithium (foot note 1). Samples results are currently overdue due to excessive demand for lithium testing and are expected in the next 2-3 weeks.

In the meantime, Terrain has engaged the services of a senior geologist with extensive field experience with lithium bearing pegmatites from RSC - Mining & Minerals Exploration who will be on site next week to better assess the known pegmatite occurrences. The RSC team will be following up petrology sample data received by the Company that highlighted the possible existence of lithium-rich lepidolite mineralisation (refer to Appendix 1).

Wildviper Gold project – Update

Terrain's geological team was on site during February mapping and sampling several areas.

Address: Suite 2, 28 Outram Street, West Perth WA 6005 Postal: PO Box 79, West Perth, WA 6872

T: +61 8 9381 5558 E: terrain@terrainminerals.com.au W: www.terrainminerals.com.au

Foot Note 1:

Refer to ASX release:

6 December 2022 - Smokebush - Pegmatite Swarms Identified, Sampling for Lithium Mineralisation Underway.

7 February 2023 - Smokebush - 2023 Field Season Now Underway, IP Survey & MMI Soils Programs

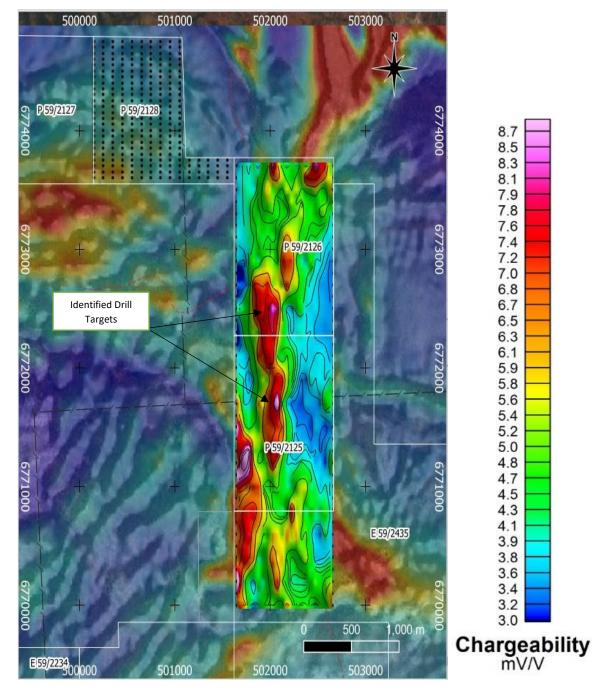


Diagram 1. Smokebush Gradient Array IP Resistivity with Contours & Legend

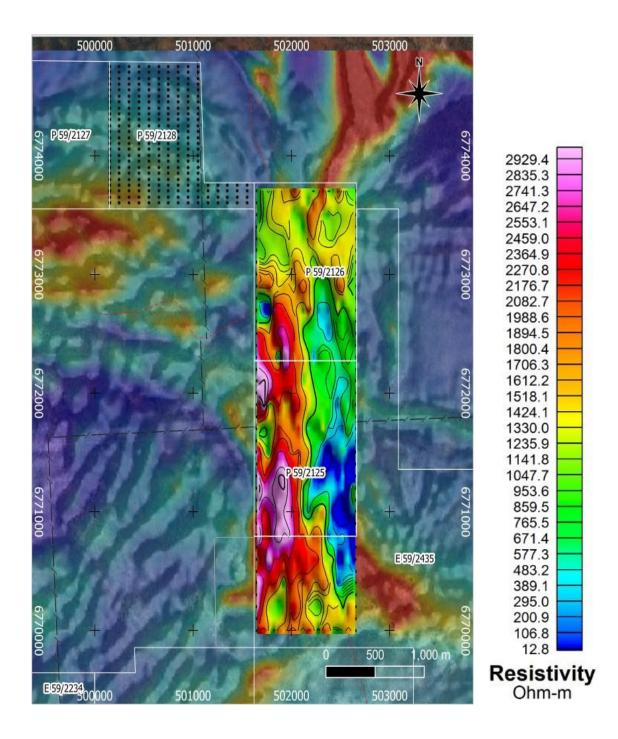


Diagram 2. Smokebush Gradient Array IP Chargeability with Contours

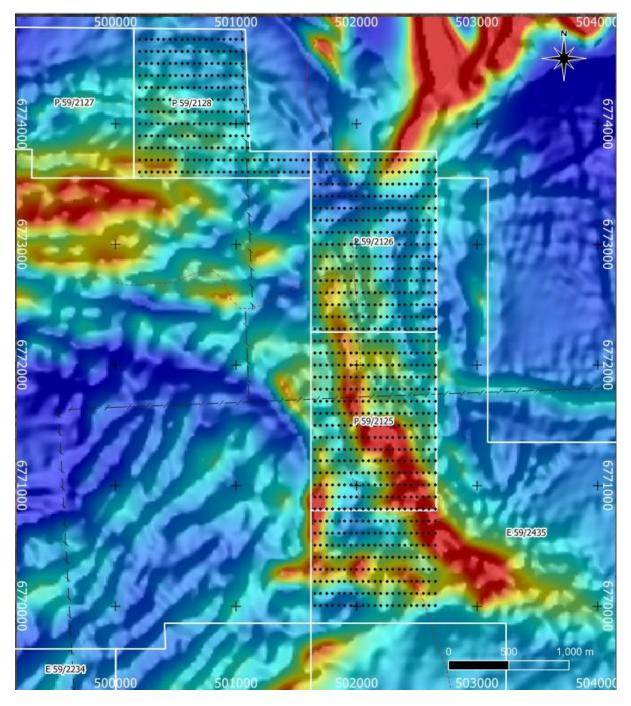


Diagram 3: The above plan shows the survey points for the current Induced Polarisation (IP) survey. The specifications and details of the IP survey include 200 metre line spacing (with infill 100 metre line spacing order any anomaly), and 50 metre along line sample spacing.

This IP survey is designed to detect and map the location of any sulphides present within the underlying bedrock, which is potentially associated with the high-grade gold mineralisation. This exploration technique for discovering gold mineralisation has proven successful in the past across the Yalgoo gold province.

Previous drilling by Terrain at its Monza target appears to have established a possible positive relationship between the increased occurrence of sulphide mineralisation and higher recorded gold grades.

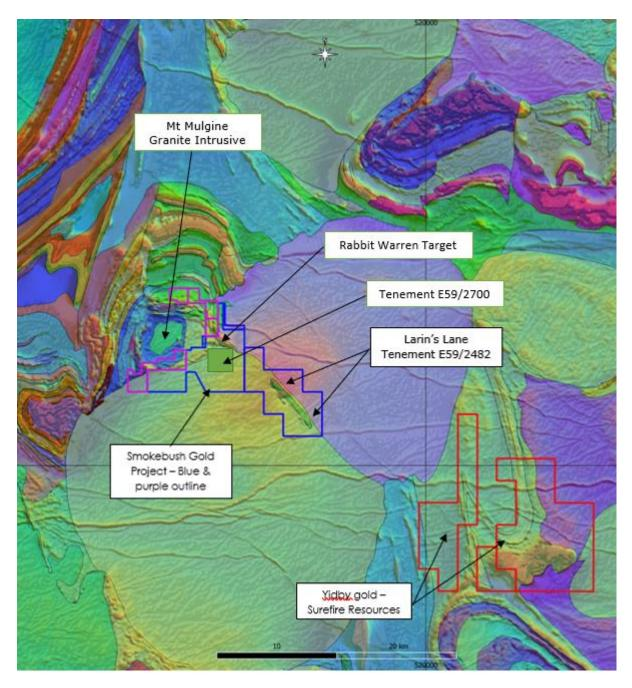


Diagram 4: Smokebush Project Location: The Mt Mulgine granite intrusive can been identified and shows that Terrain pegmatites are in the so-called Goldilocks zone for potential lithium mineralisation. The area also hosts Terrains new Larin's Lane gold target a ~4.5km long by 200-300m wide untested and undercover greenstone that is wedged between two granites.

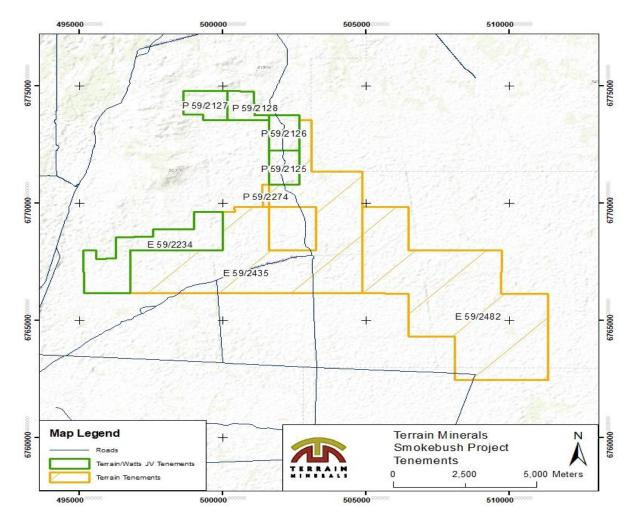


Diagram 5: Smokebush Project Location (tenements 100%). The new Hurley IP target is located on P59/2126 with the other target located on P59/2125 and north of Paradise city which is located on E59/2435. Monza is located on P59/2128.

Location & Access

The Smokebush Project area is located approximately ~350km from Perth Western Australia and 85 kilometres east northeast of the Perenjori township and 65 kilometres west of Paynes Find within the Yalgoo Mineral Field. The tenements can be accessed via the unsealed Perenjori - Warriedar Road, and thence via extensive historical exploration grid lines, station tracks and fences lines.

The now 100% owned project consist of Prospecting Licenses (P59/2125, 2126, 2127, 2128 & 2774) and Exploration Licence E59/2234, 2435, 2482 & 2700 (refer to diagram 1).

The geology of the area consists predominantly of a complexly folded, regionally metamorphosed Archaean greenstone sequence at the southern end of the Yalgoo Singleton Greenstone Belt that has been subjected to multi-phase granitoid intrusion. Located adjacent to a large tungsten resource at Mt Mulgine (Tungsten Mining NL) and a number of recently developed gold open pit mines (Minjar Gold Pty Ltd).

Justin Virgin Executive Director

For further information, please contact:

Justin Virgin - Executive Director Email: terrain@terrainminerals.com.au Phone: +61 8 9381 5558

Appendix 1

Brief Petrographic Descriptions

SAMPLE NO: Sample 11

8

LOCATION: Smokebush Area

TYPE: Rock Chip GDA 499841mE 6768823mN

FIELD IDENTIFICATION: Weathered muscovite aggregate - possible lepidolite.

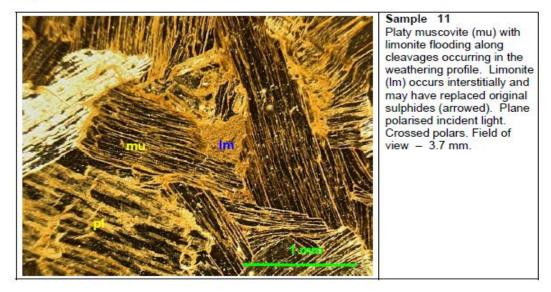
SECTION TYPE: Thin Section


DESCRIPTION:

Medium to coarse grained (up to 4 mm), interlocking platy muscovite dominates in the phyllosilicate aggregate and is associated with minor anhedral quartz in one portion of the sample. Limonite has penetrated along grain boundaries and cleavage planes in the weathering profile and has imparted the brownish/purpalish colour in hand specimen. Limonite/goethite concentrations occurring interstitially in the platy muscovite host may have represented original sulphides (?).

Comments: The dominance of platy muscovite associated with minor quartz may have a pneumatolytic source associated with a granitic parent. The mica is potentially Li – rich although this will need to be confirmed by analysis. The purplish colour is partially masked by limonite – flooding in the weathering profile. Possible sulphides have also been oxidised.

CLASSIFICATION: Medium to coarse grained muscovite assemblage associated with minor quartz and possibly original sulphides. Li content of the mica will need to be established by laboratory analysis.





Reference: Internal Terrain Report - Petrology report compiled by Pathfinder Exploration Pty Ltd.

Note: For additional information refer to ASX announcement:

- **2 December 2019 -** Farm-in Agreement for the Smokebush Gold Project at Mt Mulgine, 65km West of Paynes Find WA.
- 18 December 2019 Smokebush Exceptional Historic Drilling Results Identified During Project Due Diligence.
- 3 March 2020 Exciting Results from Smokebush Gold Project.
- 08 October 2020 High Grade Rock Chips at Smokebush Gold Project.
- 12 October 2020 Exciting Drilling Results at Smokebush Gold Project.
- **3 December 2020** New Application Granted with Exciting Historic Results at the Paradise City Gold Prospect -Smokebush Gold Project.
- 12 February 2021 Ground Geophysics & Mapping Refines Targeting Matrix at Smokebush Gold Project.
- 17 March 2021 Drilling & Project Update Smokebush Gold Project.
- 22 April 2021 2,100m RC Drilling Program Commenced at the Smokebush Gold Project.
- 27 May 2021 New Rock Chip Samples & Drilling Update Smokebush Gold Project.
- 19 July 2021 Positive First Pass Drilling Results Smokebush Gold Project.
- 13 September 2021 New Geological Interpretation (Monza) & Exploration Update, Smokebush Gold Project.
- 23 August 2022 New Project Calytrix & Smokebush & Wild-viper Gold Project Updates.
- 2 December 2022 Acquisition Smokebush JV Tenement Now 100% owned.
- 6 December 2022 Smokebush Pegmatite Swarms Identified, Sampling for Lithium Mineralisation Underway.
- **7 February 2023** Smokebush 2023 Field Season Now Underway, IP Survey & MMI Soils Programs

ABOUT TERRAIN MINERALS LIMITED:

Terrain Minerals Limited (ASX:TMX) is a mineral exploration company with a Western Australian based asset portfolio consisting of:

- **Investments:** As of the date of this announcement, Terrain holds 650,000 Red 5 Limited shares (ASX: RED) from the GW sale.
- Lort River Western Australian Rare Earth Elements exploration project 100% owned. Covering 320km2 of highly prospective exploration acreage for REE within the now tightly held and emerging southern Esperance clay hosted REE province of Western Australia Cube Consulting has been appointed to ensure that all exploration drilling is compliant with JORC code. Terrain is currently planning for a large wide spaced 8,500m 1600m by 1600m, 60m deep air core program over tenement package under way. All holes will be drilled to be JORC compliant. Drilling aims to test two targets: Firstly: Shallow clay REE and Secondly: Bottom of hole samples will be testing for Tropical style gold and Nova style base metal targets.

- Smokebush (SB) WA Gold exploration Project 100% owned Terrain has identified multiple drill targets along with several other prospective areas. Terrain executed its extraordinarily successful maiden RC drill program in 2020, which followed up on historic drilling and extended mineralisation a further 400m, (now 700m in length). As well as identifying a new zone Monza Norths that appears to be on a different orientation. MMI soil sampling results are pending at Larin's Lane, and an IP survey is being completed over Paradise City, Hurleyadn Monza. Refer to the above release for comprehensive update.
- **SB Lithium -** 15+ pegmatites identified to date, ranging from 5m to 30m wide and up to 200m long until appearing to go under cover. These areas have been sampled and results are expected first Q 2023. Terrain intends to drill these pegmatites subject to sample results identify Lithium mineralisation.
- **Wild-viper** WA gold exploration Project 100% owned which incorporates the strategic land holding known as Wilson Patch (WP). Wild-viper tenement package is strategically located and surrounds Red5 Ltd Great Western Project (GW) as well as being adjacent to Northern Stars (ASX: NST) Bundarra gold deposits.
- **Project Review** Terrain Minerals continues to investigate potential projects across various commodities including Gold, Copper, Nickel, and other industrial minerals, REE and the platinoids groups of metals in Australia and in other jurisdictions like Africa, Continental Europe, and the Americas.

Authority

This announcement has been authorised for release by the Justin Virgin Director of Terrain Minerals Limited.

Competent Person Statement:

The information in this report that relates to Exploration Results are based on information compiled by Mr. B. Bell, who is a Member of the Australian Institute of Geoscientists and is a consultant retained by Terrain Minerals Ltd. Mr Bell is a shareholder and options holder of Terrain Minerals Ltd. Mr Bell has sufficient experience which is relevant to the style of mineralisation and type of deposit under consideration and to the activity which he is undertaking to qualify as a Competent Person as defined in the 2012 Edition of the 'Australasian Code for Reporting of Exploration Results, Mineral Resources and Ore Reserves'. Mr. Bell consents to the inclusion in the report of the matters based on his information in the form and context in which it appears.

ASX Listing Rule 14.3

In accordance with ASX Listing Rule 14.3 and its Constitution, the Company advises that valid nominations for the position of director remain open throughout the year.

Compliance Statement:

The Company notes that within the announcement all the information is referenced directly to the relevant original ASX market releases of that technical data.

Terrain would like to confirm to readers that it is not aware of any new information or data that materially affects the information included in the relevant market announcement and, in the case of the estimates of mineral resources, that all material assumptions and technical parameters underpinning the estimates in the relevant market announcement continue to apply and have not materially changed.

Disclaimer:

Information included in this release constitutes forward looking statements. Often, but not always, forward looking statements can generally be identified by the use of forward-looking words such as "may", "will", "expect", "intend", "plan", "estimate", "anticipate", "continue" and "guidance" or other similar words, and may include, without limitation, statements regarding plans, strategies and objectives of management, anticipated production or construction commencement dates and expected costs or production outputs.

Forward looking statements inherently involve known and unknown risks, uncertainties and other factors that may cause the company's actual results, performance and achievements to differ materially from any future results, performance or achievements. Relevant factors may include, but are not limited to, changes in commodity prices, foreign exchange fluctuations and general economic conditions, increased costs and demand for production inputs, the speculative nature of exploration and project development, including the risks of

obtaining necessary licences and permits and diminishing quantities or grades of reserves, political and social risks, changes to the regulatory framework within which the company operates or may in the future operate environmental conditions including extreme weather conditions, staffing and litigation

Forward looking statements are based on the company and its management's assumptions made in good faith relating to the financial, market, regulatory and other relevant environments that exist and effect the company's business operations in the future. Readers are cautioned not to place undue reliance on forward looking statements.

Forward looking statements are only current and relevant for the date of issue. Subject to any continuing obligations under applicable law or any relevant stock exchange listing rules, in providing this information the company does not undertake any obligation to publicly update or revise any of the forward-looking statements or advise of any change in events, conditions or circumstances on which such statement is based.

JORC Code, 2012 Edition – Table 1 report template

Section 1 Sampling Techniques and Data

(Criteria in this section apply to all succeeding sections.)

Criteria	JORC Code explanation	Commentary
Sampling techniques	 Nature and quality of sampling (eg cut channels, random chips, or specific specialised industry standard measurement tools appropriate to the minerals under investigation, such as down hole gamma sondes, or handheld XRF instruments, etc). These examples should not be taken as limiting the broad meaning of sampling. Include reference to measures taken to ensure sample representivity and the appropriate calibration of any measurement tools or systems used. Aspects of the determination of mineralisation that are Material to the Public Report. In cases where 'industry standard' work has been done this would be relatively simple (eg 'reverse circulation drilling was used to obtain 1 m samples from which 3 kg was pulverised to produce a 30 g charge for fire assay'). In other cases more explanation may be required, such as where there is coarse gold that has inherent sampling problems. Unusual commodities or mineralisation types (eg submarine nodules) may warrant disclosure of detailed information. 	 IP is a ground geophysical technique used in mineral exploration to identify the electrical properties of subsurface minerals, such as sulphides. Source electrodes induce and measure a potential field in the ground. From this data, the rock chargeability and corresponding resistivity can be measured. The methods is useful for indicating potential sulphide mineralisation associated with gold mineralised as noted by Warriedar Resources (ASX: WA8) in their 12 January 2023 ASX release. (Warriedar Resources neighbors Terrain Minerals' Smokebush Project). A total of 53 lines of gradient surveys were undertake and were split into four blocks with four transmitter (TX) lines. Reading where taken every second line (200 metres spacing). Any anomalous IP responses were followed up with 100 metre spaced infill before moving to the next survey block. The IP receiver (Rx) dipole were located 50 metres apart. Data was collected in time domain with a 50% duty cycle and a base frequency of 0.125Hz.
Drilling techniques	 Drill type (eg core, reverse circulation, open-hole hammer, rotary air blast, auger, Bangka, sonic, etc) and details (eg core diameter, triple or standard tube, depth of diamond tails, face-sampling bit or other type, whether core is oriented and if so, by what method, etc). 	Not applicable
Drill sample recovery	 Method of recording and assessing core and chip sample recoveries and results assessed. Measures taken to maximise sample recovery and ensure representative nature of the samples. Whether a relationship exists between sample recovery and grade and whether sample bias may have occurred due to preferential loss/gain of fine/coarse material. 	Not applicable
Logging	 Whether core and chip samples have been geologically and geotechnically logged to a level of detail to support appropriate Mineral Resource estimation, mining studies and metallurgical studies. 	Not applicable

Criteria	JORC Code explanation	Commentary
	 Whether logging is qualitative or quantitative in nature. Core (or costean, channel, etc) photography. The total length and percentage of the relevant intersections logged. 	
Sub-sampling techniques and sample preparation	 If core, whether cut or sawn and whether quarter, half or all core taken. If non-core, whether riffled, tube sampled, rotary split, etc and whether sampled wet or dry. For all sample types, the nature, quality and appropriateness of the sample preparation technique. Quality control procedures adopted for all sub-sampling stages to maximise representivity of samples. Measures taken to ensure that the sampling is representative of the in situ material collected, including for instance results for field duplicate/second-half sampling. Whether sample sizes are appropriate to the grain size of the material being sampled. 	Not applicable
Quality of assay data and laboratory tests	 The nature, quality and appropriateness of the assaying and laboratory procedures used and whether the technique is considered partial or total. For geophysical tools, spectrometers, handheld XRF instruments, etc, the parameters used in determining the analysis including instrument make and model, reading times, calibrations factors applied and their derivation, etc. Nature of quality control procedures adopted (eg standards, blanks, duplicates, external laboratory checks) and whether acceptable levels of accuracy (ie lack of bias) and precision have been established. 	Not applicable
Verification of sampling and assaying	 The verification of significant intersections by either independent or alternative company personnel. The use of twinned holes. Documentation of primary data, data entry procedures, data verification, data storage (physical and electronic) protocols. Discuss any adjustment to assay data. 	Not applicable
Location of data points	 Accuracy and quality of surveys used to locate drill holes (collar and down-hole surveys), trenches, mine workings and other locations used in Mineral Resource estimation. Specification of the grid system used. Quality and adequacy of topographic control. 	 All coordinates are based on Map Grid Australia (MGA) Zone 50 datum GDA94.

Criteria	JORC Code explanation	Commentary
Data spacing and distribution	 Data spacing for reporting of Exploration Results. Whether the data spacing and distribution is sufficient to establish the degree of geological and grade continuity appropriate for the Mineral Resource and Ore Reserve estimation procedure(s) and classifications applied. Whether sample compositing has been applied. 	Not applicable
Orientation of data in relation to geological structure	 Whether the orientation of sampling achieves unbiased sampling of possible structures and the extent to which this is known, considering the deposit type. If the relationship between the drilling orientation and the orientation of key mineralised structures is considered to have introduced a sampling bias, this should be assessed and reported if material. 	 Geophysical surveys are oriented east-west to provide introductory information on sub-surface geology, generally believed to be approximately north-south.
Sample security	The measures taken to ensure sample security.	Not applicable
Audits or reviews	• The results of any audits or reviews of sampling techniques and data.	 Survey data was reviewed, processed and interpreted by leading independent consulting firm, Newexco.

Section 2 Reporting of Exploration Results

(Criteria listed in the preceding section also apply to this section.)

Criteria	JORC Code explanation	Commentary
Mineral tenement and land tenure status	 Type, reference name/number, location and ownership including agreements or material issues with third parties such as joint ventures, partnerships, overriding royalties, native title interests, historical sites, wilderness or national park and environmental settings. The security of the tenure held at the time of reporting along with any known impediments to obtaining a licence to operate in the area. 	 The Exploration Results are from within Prospecting License 59/2125 and P59/2126, which is 100% held and operated by Terrain Minerals. P 59/2125 and P 59/2126 are located approximately 350 kilometres north of Perth, Western Australia, and 65 kilometres west of Paynes Field, within the Yalgoo Mineral Field. There are no known material issues with third parties in relation to these tenements. The tenements in good standing with no know impediments to exploration.
Exploration done by other parties	Acknowledgment and appraisal of exploration by other parties.	 Historic work has been completed over these tenements, including drilling, geophysical surveys and surface sampling. Previous operators of these tenements include: Westfield Minerals (1965), Minefields Exploration (1970-1982), ANZEO (1970-1982), Golconda (1983), General Gold Resources NL (1991-1993), Renison Goldfields Consolidated (1993-1996), Normandy Exploration (1997-

Criteria	JORC Code explanation	Commentary
		 1999), Gindalbie Gold NL (1999-2006), Vital Metals (2005-2009), Minjar Gold (1999-2007), Hazelwood Resources (2010-2015) and Tungsten Mining (2015-2017) Terrain Minerals has no reason to question the quality or results of the exploration activities undertaken by previous holders of these tenements.
Geology	• Deposit type, geological setting and style of mineralisation.	 The Smokebush Project covers a region in the Yalgoo-Singleton Greenstone Belt comprising supracrustal greenstone rocks, including mafic and felsic volcanic rocks, banded iron formation (BIF) and clastic sedimentary rocks. Mineralisation style is Archaean orogenic gold.
Drill hole Information	 A summary of all information material to the understanding of the exploration results including a tabulation of the following information for all Material drill holes: easting and northing of the drill hole collar elevation or RL (Reduced Level – elevation above sea level in metres) of the drill hole collar dip and azimuth of the hole down hole length and interception depth hole length. If the exclusion of this information is justified on the basis that the information is not Material and this exclusion does not detract from the understanding of the report, the Competent Person should clearly explain why this is the case. 	 No drilling included in this report.
Data aggregation methods	 In reporting Exploration Results, weighting averaging techniques, maximum and/or minimum grade truncations (eg cutting of high grades) and cut-off grades are usually Material and should be stated. Where aggregate intercepts incorporate short lengths of high grade results and longer lengths of low grade results, the procedure used for such aggregation should be stated and some typical examples of such aggregations should be shown in detail. The assumptions used for any reporting of metal equivalent values should be clearly stated. 	No drilling included in this report
Relationship between mineralisation widths and	 These relationships are particularly important in the reporting of Exploration Results. If the geometry of the mineralisation with respect to the drill hole angle is known, its nature should be reported. If it is not known and only the down hole lengths are reported, there 	No drilling included in this report.

Criteria	JORC Code explanation	Commentary
intercept lengths	should be a clear statement to this effect (eg 'down hole length, true width not known').	
Diagrams	 Appropriate maps and sections (with scales) and tabulations of intercepts should be included for any significant discovery being reported These should include, but not be limited to a plan view of drill hole collar locations and appropriate sectional views. 	 Appropriate maps and the relevant associated diagrams have been included within the body of this report.
Balanced reporting	 Where comprehensive reporting of all Exploration Results is not practicable, representative reporting of both low and high grades and/or widths should be practiced to avoid misleading reporting of Exploration Results. 	 No drilling included in this report.
Other substantive exploration data	 Other exploration data, if meaningful and material, should be reported including (but not limited to): geological observations; geophysical survey results; geochemical survey results; bulk samples – size and method of treatment; metallurgical test results; bulk density, groundwater, geotechnical and rock characteristics; potential deleterious or contaminating substances. 	 There is no meaningful or material historic exploration data known to Terrain Minerals that is considered relevant to the Exploration Results contained within this report.
Further work	 The nature and scale of planned further work (eg tests for lateral extensions or depth extensions or large-scale step-out drilling). Diagrams clearly highlighting the areas of possible extensions, including the main geological interpretations and future drilling areas, provided this information is not commercially sensitive. 	 Future work, including any relevant diagrams and/or geological interpretations, are discussed within the body of this report