# **ASX Announcement**



6 April 2023

ABN: 45 116 153 514 ASX: TMX

# Quarterly Activities Report: March 2023

**Terrain Minerals Limited (ASX: TMX)** (**Terrain**) is pleased to provide the following update on its activities for the March 2023 guarter:

#### **HIGHLIGHTS:**

#### Smokebush 100% - Gold & Lithium - Exploration Project

- IP Survey commenced:
  - o Identifies drill targets at Hurley, Paradise City
  - Preparation to drill test underway, including data processing
  - IP survey at Monza underway
- Larin's Lane Mobile Metal Ion (MMI) soils sampling completed
  - o 834 samples pending Gold
- 'Pegmatite' Swarms Identified (~20+)
  - o RFC Lithium experts site visit
  - Rock chip samples pending (late)

#### **Lort River Project 100% – Clay Rare Earth Elements (REE)**

- Approval process for drilling continue to advance
  - Land holder meeting conducted on site
- Gold & Base metal potential also being assessed

#### Wildviper

Site visit completed with new rock chip samples submitted

#### **Corporate Update**

- Strongly supported Share Purchase Plan (SPP) targeting \$800,000 at 0.006c
  - Successful raised \$1,066,059 (\$266k oversubscriptions accepted)
  - Strong Directors Support for \$120,000 (20 million shares)
- Investments 650,000 shares in Red5 Ltd (ASX: RED)
- Board Changes appointment/resignation:
  - o Mr Xavier Braud Geologist appointed as NED
- New opportunities continue to be applied for and reviewed
- Half yearly report released on 10<sup>th</sup> March 2023
  - o Available on ASX web site and at <a href="https://www.terrainminerals.com.au">www.terrainminerals.com.au</a>

Address: Suite 2, 28 Outram Street, West Perth WA 6005 Postal: PO Box 79, West Perth, WA 6872

T: +61 8 9381 5558 E: terrain@terrainminerals.com.au W: www.terrainminerals.com.au

## **Smokebush Project - Gold & Lithium**

During the Quarter, Terrain commenced three separate exploration initiatives over multiple areas at its 100% owned Smokebush project, targeting gold and Lithium.

#### Induced Polarisation (IP) New Drill Targets Identified

The IP program (two passes) has been completed by the Newexco Exploration team around the Hurley & Paradise City prospects areas. The initial data is ground-based gradient array IP shown in plan view or single dimension. <u>Currently two drill worth gold anomalies have been identified</u>; both of these targets are located under cover. The first being ~400 metres long located near Hurley with the second ~600 metres long located near Paradise City with both previously unknown (refer to Diagram 1, 2 & 3).

The IP survey over Monza has commended. The next stage of the survey is dipole-dipole IP to enable a 3D modelling for targeting purposes, drilling permits (POW) have already been granted over key areas.

#### Larin Lane: Soil Sampling Program Completed - Gold Exploration

XM Logistic has completed the close spaced Mobile Metal Ion (MMI) soil sampling program over the Larin's Lane target area with 834 sample submitted to the Company's assay lab for multi-element analysis (foot note 1). The results from this sampling program are expected within the next two weeks (refer to Diagram 6 & picture A, B & C).

#### **Smokebush - Pegmatite Samples & Further Field Activities**

Terrain has recently identified 20+ pegmatites and has sampled them for Lithium (foot note 1). Samples results are currently overdue due to excessive demand for lithium testing and are expected shortly.

Senior geologist with extensive field experience with lithium bearing pegmatites from RSC - Mining & Minerals Exploration have visited site, they have submitted additional samples and intend to conduct a further site visit once samples results have been received back. Terrain will look at the possibility of drill testing any of the identified areas if they are identified as being quality targets.

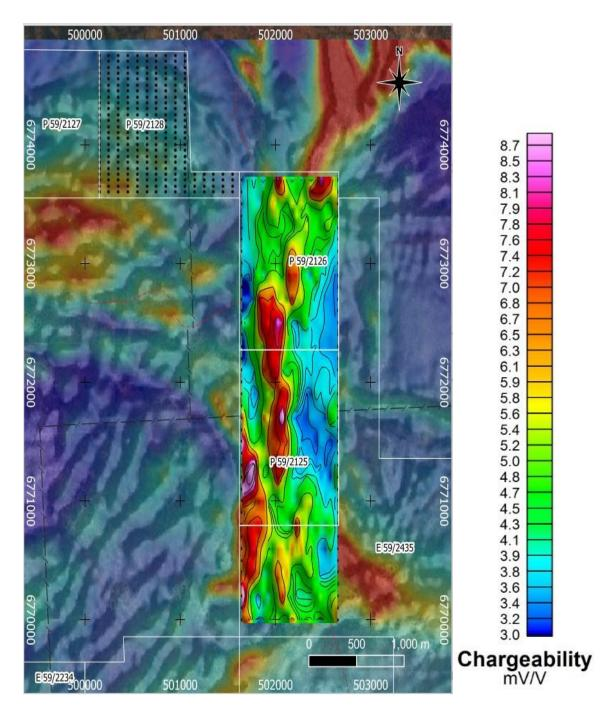
#### Foot Note 1:

There is no guarantee that the pegmatites at Smokebush are mineralised for lithium.

#### Refer to ASX release:

**6 December 2022 -** Smokebush - Pegmatite Swarms Identified, Sampling for Lithium Mineralisation Underway. **7 February 2023** - Smokebush - 2023 Field Season Now Underway, IP Survey & MMI Soils Programs

17 March 2023 - Smokebush IP Survey & Lithium Update Priority Gold Drill Targets Emerging



**Diagram 1.** Smokebush Gradient Array IP Resistivity with Contours & Legend.

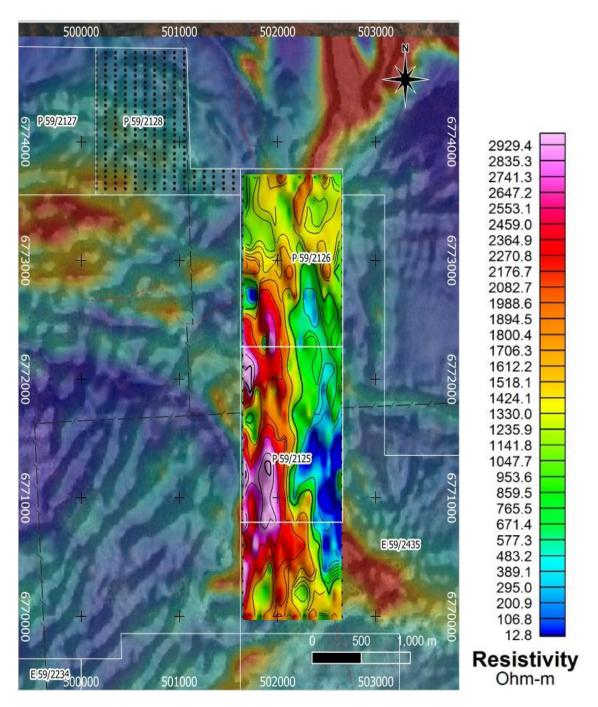
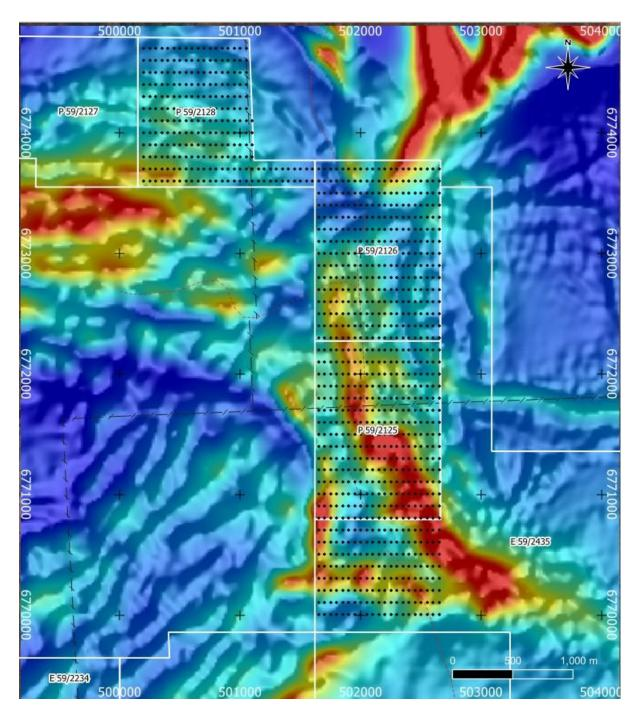


Diagram 2. Smokebush Gradient Array IP Chargeability with Contours.



**Diagram 3:** The above plan shows the survey points for the current Induced Polarisation (IP) survey. The specifications and details of the IP survey include 200 metre line spacing (with infill 100 metre line spacing order any anomaly), and 50 metre along line sample spacing.

The IP survey is designed to detect and map the location of any sulphides present within the underlying bedrock, which is potentially associated with the high-grade gold mineralisation. This exploration technique for discovering gold mineralisation has proven successful in the past across the Yalgoo gold province.

Previous drilling by Terrain at its Monza target appears to have established a possible positive relationship between the increased occurrence of sulphide mineralisation and higher recorded gold grades.



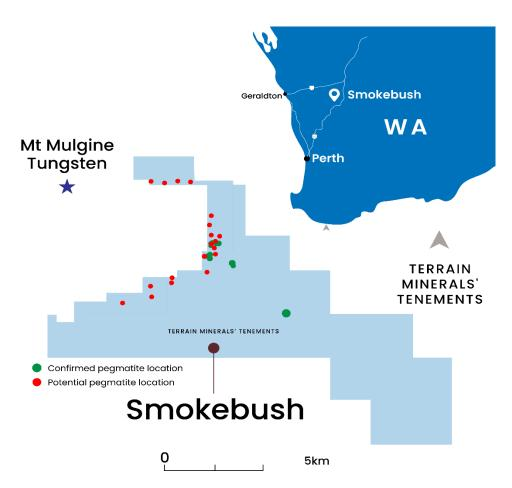
**Picture A:** XM Logistics team member at Larins Lane. The soil sampling program utilised the mobile metal ion (or MMI) soil sampling technique (Note: all sample collection tooling is plastic).



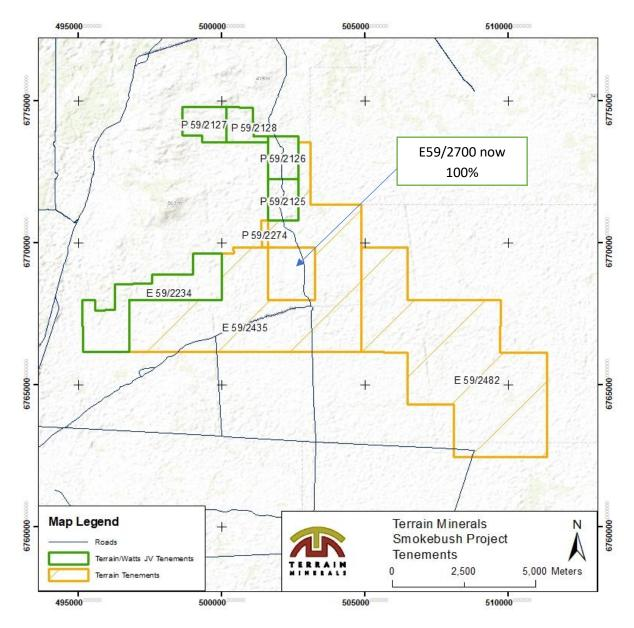
**Picture B:** XM Logistics team member sampling at Larins Lane.



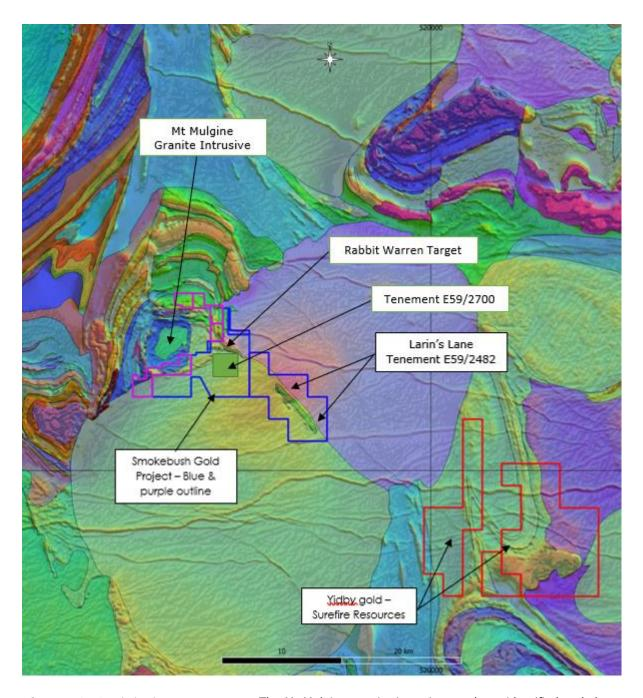
**Picture C:** XM Logistics Larin's Lane (Smokebush) site office and accommodation at Larins Lane during the sampling program.



**Diagram 4:** Smokebush Project Location. Red and Green indicate location of known pegmatites.



**Diagram 5:** Smokebush Project Location (tenements outlined in Green previously 80% now 100% being the same as the orange outlined tenements. E59/2700 was previously not owned by Terrain and is strategically situated along the structure that runs between Rabbit Warrens and down to Larin's Lane (refer to Diagram 6).



**Diagram 6:** Smokebush Project Location: The Mt Mulgine granite intrusive can been identified and shows that Terrain pegmatites are in the so-called Goldilocks zone for potential lithium mineralisation (refer to foot note 2). The area also hosts Terrains new Larin's Lane gold target a ~4.5km long by 200m-300m wide untested and undercover greenstone that is wedged between two granites. The total area is now 100% held by Terrain with E59/2700 tenement also included following the recent transaction that consolidated the area.

#### Foot Note 2:

- 1 Refer to: Two examples of pegmatite geology hosting lithium mineralisation within WA;
  - Red Dirt Metals Ltd (ASX: RDT) announcement on 8 April 2022.
  - Global Lithium Resources Ltd (ASX: GL1) announcement on 1 August 2022.

#### 2 - Refer to:

 Hannans Ltd (ASX: HNR) announcement of 17 October 2022 for further information on lithium "goldilocks zone".

#### **Location & Access**

The Smokebush Project area is located approximately ~350km from Perth Western Australia and 85 kilometres east northeast of the Perenjori township and 65 kilometres west of Paynes Find within the Yalgoo Mineral Field. The tenements can be accessed via the unsealed Perenjori - Warriedar Road, and thence via extensive historical exploration grid lines, station tracks and fences lines.

The now 100% owned project consist of Prospecting Licenses (P59/2125, 2126, 2127, 2128 & 2774) and Exploration Licence E59/2234, 2435, 2482 & 2700 (refer to Diagram 5).

The geology of the area consists predominantly of a complexly folded, regionally metamorphosed Archaean greenstone sequence at the southern end of the Yalgoo Singleton Greenstone Belt that has been subjected to multi-phase granitoid intrusion. Located adjacent to a large tungsten resource at Mt Mulgine (Tungsten Mining NL) and a number of recently developed gold open pit mines (Minjar Gold Pty Ltd).

Note: For additional information refer to ASX announcement:

- 2 December 2019 Farm-in Agreement for the Smokebush Gold Project at Mt Mulgine, 65km West of Paynes Find WA.
- 18 December 2019 Smokebush Exceptional Historic Drilling Results Identified During Project Due Diligence.
- 3 March 2020 Exciting Results from Smokebush Gold Project.
- **08 October 2020 -** High Grade Rock Chips at Smokebush Gold Project.
- 12 October 2020 Exciting Drilling Results at Smokebush Gold Project.
- 3 December 2020 New Application Granted with Exciting Historic Results at the Paradise City Gold Prospect -Smokebush Gold Project.
- 12 February 2021 Ground Geophysics & Mapping Refines Targeting Matrix at Smokebush Gold Project.
- 17 March 2021 Drilling & Project Update Smokebush Gold Project.
- 22 April 2021 2,100m RC Drilling Program Commenced at the Smokebush Gold Project.
- 27 May 2021 New Rock Chip Samples & Drilling Update Smokebush Gold Project.
- 19 July 2021 Positive First Pass Drilling Results Smokebush Gold Project.
- 13 September 2021 New Geological Interpretation (Monza) & Exploration Update, Smokebush Gold Project.
- 23 August 2022 New Project Calytrix & Smokebush & Wild-viper Gold Project Updates.
- 2 December 2022 Acquisition Smokebush JV Tenement Now 100% owned.
- 6 December 2022 Smokebush Pegmatite Swarms Identified, Sampling for Lithium Mineralisation Underway.
- **7 February 2023** Smokebush 2023 Field Season Now Underway, IP Survey & MMI Soils Programs
- 17 March 2023 Smokebush IP Survey & Lithium Update Priority Gold Drill Targets Emerging

## **Lort River - Rare Earth Project**

Terrain has previously announced that clay type rare earth elements (**REE**) have been discovered over large areas within its 100% owned Lort River Project. The tenements cover a total area of 320km² of highly prospective exploration acreage for REE within the now tightly held and emerging southern Esperance clay hosted REE province of Western Australia (refer to Diagram 7). The project areas are predominately situated over freehold agricultural land and located within 50km of the town and port of Esperance and located between other ASX explorers who have already demonstrated the existence of clay hosted REE within the region (Refer to Diagram 10 to 11).

#### **Key Consultant Appointed**

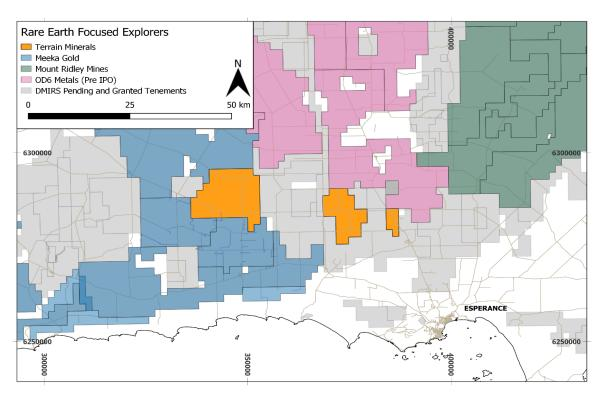
Terrain has engaged WA based Cube Consulting Pty Ltd (**Cube**) to assist with strategic exploration planning with the goal of compiling a maiden resource at Lort River as soon as possible. Cube has extensive REE experience and corresponding resource modelling and will assist Terrain to achieve its objectives ensuring all activities are executed effectively and carried out to a standard to support the reporting of any future Mineral Resource Estimates.

#### **Cube's scope of work includes:**

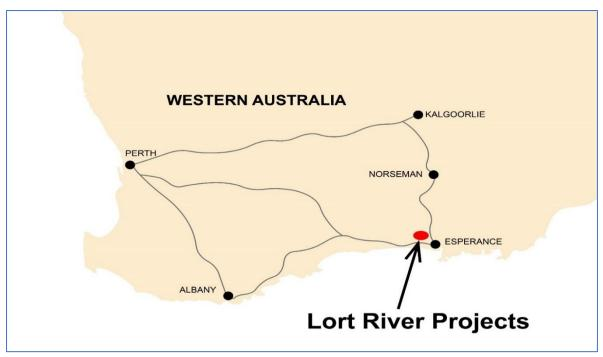
 Plan first pass drill program across Terrain tenements to support reporting of an Exploration Target.

- Provide recommendations on processes and procedures for drilling to ensure information is collected at a standard to support future Mineral Resource Estimates in line with the requirements of the JORC Code.
- Preparation of maps for a Program or works (POW) application.

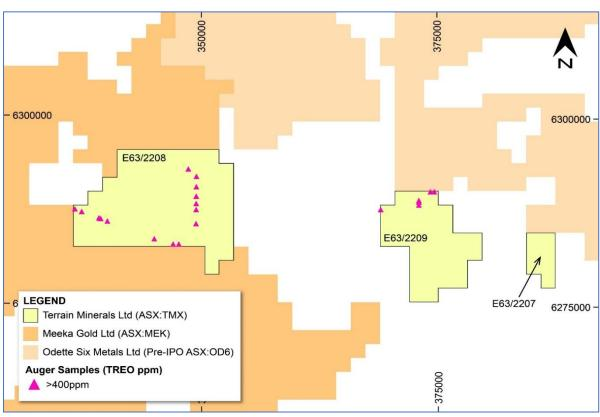
Terrain intends to conduct air core drilling over all areas with the aim of being able to bring all data into a resource as soon as possible, assuming the clay zones are continuous and hold grade. If this is the case the study will identify how to best execute a cost-effective drilling campaign over the Lort River tenure. It is believed that this planning will also greatly assist in reducing the overall time and lowering the costs to any future discoveries. Terrain's geological team is currently progressing through the permitting process to enable drilling, with initial land holder meetings completed.



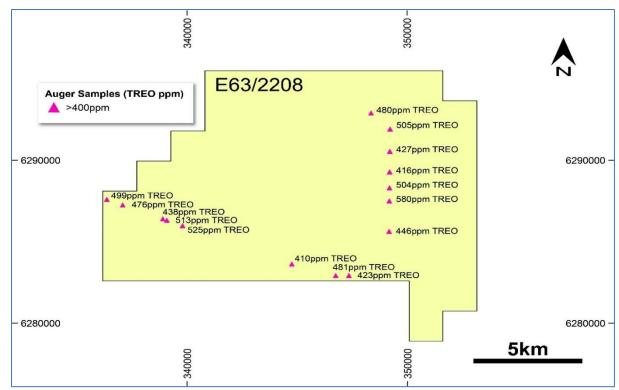
**Diagram 7:** Terrain granted Lort River, REE exploration tenements in orange.



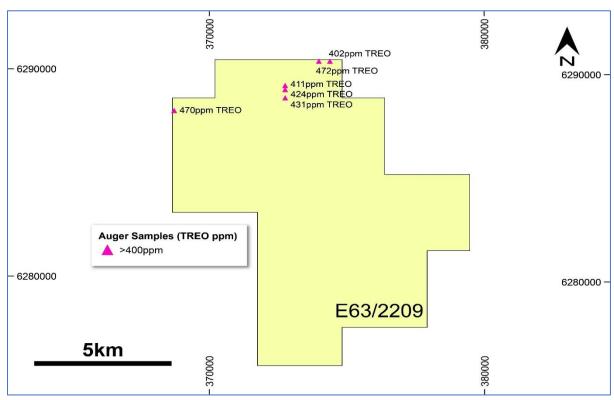
**Diagram 8:** Location of Lort River Project (TMX 100%) where surface REE clay type anomaly has been identified.



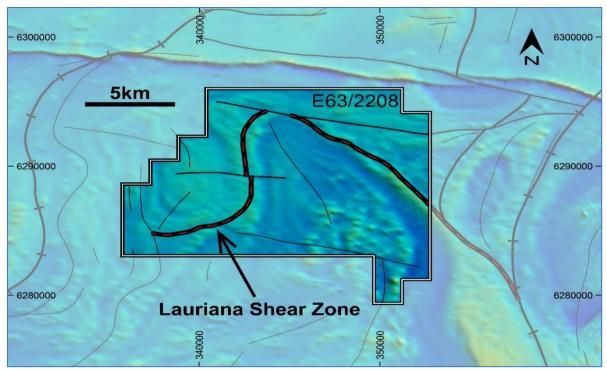
**Diagram 9**: Higher-grade rare earth surface sample locations (roadside sampling).



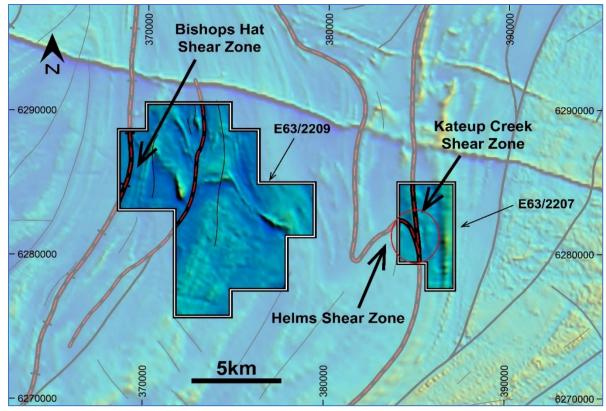
**Diagram 10:** Some of the Higher-grade rare earth surface assays (roadside sampling) within this large tenement E63/2208.



**Diagram 11:** Higher-grade rare earth surface assays within E63/2209 (roadside sampling).



**Diagram 12:** E63/2208 tenement boundary (TMX 100%) overlaid on regional magnetics showing highly prospective Lauriana Shear Zone and second order structures.



**Diagram 13:** E63/2207 and E63/2209 tenement boundaries (TMX 100%) overlaid on regional magnetics showing highly prospective regional shear zones and second order structures.

## **Lort River Project - Historic Data Review**

Terrains review of historic auger drilling data at its 100% owned Lort River Project with high-grade clay type REE soil anomaly identified over large areas.

#### **High-Grade Rare Earths Soil Anomalies Identified**

- Assays show a **high percentage of valuable magnet rare earth elements** (up to 35% of the total grade).
- The shallow auger samples returned Total Rare Earth Oxide (TREO) grades of:
  - o 580 ppm TREO in VKU28733 (25% Magnet REO of total grade)
  - 525 ppm TREO in VKU28802 (27% Magnet REO of total grade)
  - o 513 ppm TREO in VKU28806 (28% Magnet REO of total grade)
  - o 505 ppm TREO in VKU28712 (35% Magnet REO of total grade)
  - o 504 ppm TREO in VKU28729 (29% Magnet REO of total grade)

**Refer:** Collar and Drilling Tables 1 and 2 in ASX release: **30 May 2022** - High-Grade Clay Type Rare Earths (REE) Soil Anomaly Identified at Lort River Project.

- Assays also show high Scandium (Sc) grades, a valuable metal and potentially important addition to the high-grade rare earth mineralisation.
- Terrain intends to advance exploration at Lort River, targeting the underlying clay horizon below the shallow soil anomaly.
- The tenure also covers the Kateup Creek, Helms, Bishops Hat and Lauriana Shear Zones that are also prospective for gold and base metals (refer to Diagram 12 & 13) in addition to the shallow, high-grade, high value rare earth mineralisation already identified.

The exciting REE results are from historic shallow auger samples taken  $\sim 1$ m below surface and appear to have been taken along road reserves relating to early-stage gold exploration activities.

Terrain will target the more prospective underlying clay horizon where it is hoped that grades will improve within larger zones. The high-grade soil results span Terrains two western tenements (E63/2208 and E63/2209), over 300km<sup>2</sup>. The Company's eastern tenement (E63/2207) has never been explored for rare earth mineralisation and is also considered prospective for further REE soil anomalies (Refer to Diagram 9).

In addition to the high-grade rare earth soil anomalism spread across large areas of the Lort River Project, the tenure covers significant sections of major regional shear zones. This includes the Kateup Creek and Helms Shear Zone, the Bishops Hat Shear Zone and the Lauriana Shear Zone, positioned on the western side of a major bifurcation in the red island shear zone where both the Belgian and Lauriana Shears splay off to the west. In addition to rare earth targets, these shear zones present significant untested and highly prospective targets, for gold and base metals.

**Note:** For additional information refer to ASX announcement:

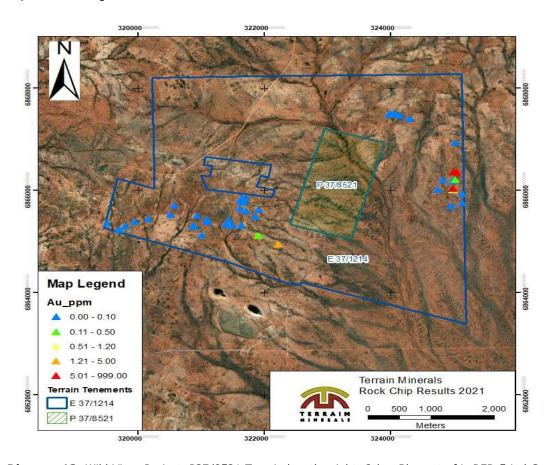
- 5 May 2022 Lort River (320km2) Rare Earth Project Highly Prospective Tenements Granted
- 30 May 2022 High-Grade Clay Type Rare Earths (REE) Soil Anomaly Identified at Lort River Project
- 21 Nov 2022 Rare Earths (REE) Exploration Planning for 2023 has Commenced at Lort River

## **Wild-viper Gold Exploration Project**

During the quarter, Terrain's geological team conducted a mapping and sampling program over two areas, following up from recent sampling results and observations.

Terrain is currently planning to conduct the next drill program between the old Bundarra home stead area and the currently shallow excavated pit located at Great Western deposit.

**Note:** Terrain is currently at the warden court dealing with a special prospecting licence (SPL) application from an opportunistic prospector who is seeking to have an area granted which is in the proximity of Terrain's proposed drilling program and so delaying ground activities. Terrain intends to defend its mineral rights within its granted tenement area, which has been systematically exploring and meeting all its expenditure obligations.



**Diagram 13:** Wild Viper Project, P37/8521 Terrain has the right. Other Blue cut of is RED 5 Ltd Great Western gold mine.

## **About Wild-viper Gold Project**

The 100% owned Gold exploration project is Located 68 km north of Leonora and adjacent to the Goldfields Highway and is situated on the Weebo pastoral leases and forms part of the historic Wilsons Patch mining area. Terrain considers this project an exciting exploration opportunity that has seen limited modern exploration. This Strategically located package is surrounded by the Great Western Gold Project (now 100% owned & being mined by Red5 Ltd - ASX: RED) and is also adjacent to Northern Star Resources (ASX: NST) Bundarra gold deposits as well the historic Black Cat workings. The now secured Wilson Patch tenement is also under explored and is highly prospective due to being held in private hands for several decades.

**Note:** For additional information refer to ASX announcement:

- **22 June 2020** Wild-viper & Smokebush Gold Projects Update. **29 June 2020** Strategic Acquisition at Wild-viper Gold Project "The Missing Piece of the Puzzle" & New Targets.
- **07 October 2020 –** Wild-viper Gold Exploration Project Update.
- 05 November 2020 Commencement of 2,650m drill program at Wild-viper Gold Project & Smokebush Gold
- 02 February 2022 High Grade Rock Chips from New Areas at Wild Viper Gold Project.
- 23 August 2022 New Project Calytrix & Smokebush & Wild-viper Gold Project Updates.

## **Corporate**

#### Share Purchase Plan (SPP) - Oversubscribed \$266,000

On 14 and 20 December 2022, Terrain announced that it would be offering a SPP to eligible shareholders to provide them with the opportunity to acquire additional share in the Company at the same price (being \$0.006 per share) as the placement which successfully completed in December 2022 raising funds of \$800,000 for Terrain.

The Company was targeting to raise \$800,000 under the SPP.

The offer was strongly supported by existing shareholders, long term supporters and some new sophisticated investors:

- Successfully raised \$1,066,059 (\$266,059 overs accepted)
- Strong Directors support for \$120,000 (20 million shares)

The SPP was completed, and a total of 177,676,394 shares, were issued on 6 February 2023.

#### **Share Investment**

As at the date of this announcement, Terrain holds 650,000 Red5 Ltd shares (ASX: RED) from the sale of the Great Western deposit and consider these remanding shares as a medium-term investment.

Current value \$117,000 at 18c (close price 05/04/23), not include in cash amounts.

#### **Board Changes - 22 February 2023**

#### New Non-Executive Director Appointed - Mr Xavier Braud

The board of Terrain is pleased to have secured the service of an experience ASX technical director. On behalf of the board and all shareholders we welcome Xavier to the team.

Mr Braud is an experienced Geologist and mining analyst with over 18 years' experience in a broad range of deposits and commodities. His geological experience spans the whole spectrum of geology from greenfield exploration to resource definition and extension.

Up until January 2023 Mr Braud was the CEO of ASX listed Benz Mining, spearheading the discovery of multiple new high grade gold zones at the Eastmain project in Quebec. During the same period, he also served on the board of another ASX listed company where he actively participated in Riversgold's transition.

For the three years prior, Mr Braud was a Resources/Mining Analyst at Patersons Securities and at Canaccord Genuity covering ASX Listed junior resources companies. This role involved researching

companies at both technical and financial level with an emphasis on identifying companies with true discovery potential.

Mr Braud is a member of the Australian Institute of Geoscientists.

#### **Director Resignation**

At the same time of the new appointment Mr Trevor Bradly resigned, to concentrate on building his consulting business, Bradley Geo Science Pty Ltd. Mr Bradley intends to continue to consult to Terrain going forward and is considered a key consultant to the Company by the board.

At the time of his resignation the board thanked Trevor for his services to the company and wish him all the best for his future endeavours.

#### **Half Yearly Report**

The Half yearly report for the period ended 31 December 2022 was released to the ASX on  $10^{th}$  March 2023. The Board would like to thank the team and trusted service providers for their efforts in ensuring a smooth and timely process.

The report is available on the ASX website and on the Terrain website (<a href="www.terrainminerals.com.au">www.terrainminerals.com.au</a>) and we encourage all shareholders to read the report.

#### **Other Securities Movements**

On 24 February 2023, the Company issued 4,000,000 unlisted options (\$0.0108 expiring 24 February 2028) to the head of exploration for consulting services rendered.

#### **General Meeting**

On 31 March 2023, the Company released details of its general of shareholders which is scheduled to be held on Friday 5 May 2023.

#### 2023 Promotional Activities Commence - Conference Schedule

Due to the quality of the Company's new portfolio and planned exploration activities. Terrain has been rolling out new investor engagement initiatives and intends to increase activities throughout 2023.

As part of this strategy, key team members will attend promotional events throughout the year, with the aim of reaching new investors throughout key mining jurisdictions to attract new interest in Terrain and to expand the company's share register base.

The Terrain team presented at the 121 Mining conference in Cape Town, South Africa in February 2023. Directly following this, the team also attended the Mining Indaba conference in Cape Town. Terrains event calendar at both events was fully booked.

Terrain is pleased that is has been able to attract and secure key meetings with international mining specialists which include international commodities trading houses, fund managers and family offices, many who have sought meetings with Terrain and were attending the event from North America, UK, EU and Southeast Asia.

#### **New Opportunities & Project Review**

Terrain continues to search, assess potential 'company making' projects including Gold, Copper, Nickel, REE's, Lithium and industrial minerals throughout Australia, other regions are also being

considered around the world with several jurisdictions of interest being identified. All economic commodities will be considered on their merits as indicated in previous Quarterly reports.

Geological assessment and discussion are ongoing on several opportunities and new areas have also been pegged, opportunities are mostly located within Western Australia which currently remains the company's main focus.

Justin Virgin Executive Director

#### For further information, please contact:

Justin Virgin - Executive Director Email: terrain@terrainminerals.com.au

Phone: +61 8 9381 5558

#### **ABOUT TERRAIN MINERALS LIMITED:**

Terrain Minerals Limited (ASX:TMX) is a minerals exploration company with a Western Australian based asset portfolio consisting of:

- **Investments:** As of the date of this announcement Terrain holds 650,000 Red 5 Limited shares (ASX: RED) from the GW sale.
- Lort River WA Rare Earth Elements exploration project 100% owned. Covering 320km2 of highly prospective exploration acreage for REE within the now tightly held and emerging southern Esperance clay hosted REE province of Western Australia Cube Consulting has been appointed to ensure that all exploration drilling is compliant with JORC code. Terrain is currently planning for a large wide spaced air core program over tenement package. Drilling aims to test two targets: Firstly: Shallow clay REE and Secondly: Bottom of hole samples will be testing for Tropical style gold and Nova style base metal targets.
- **Smokebush (SB)** WA Gold exploration Project 100% owned Terrain has identified multiple drill targets along with several other prospective areas. During the Quarter a larger IP program commend over Monza, Hurley and Paradise City areas, with several drill targets identified, the IP survey is currently ongoing. At Larin's Lane a large MMI soil program was carried out with +800 sample currently pending. Please refer to the above announcement for further details.
- **SB Lithium -** ~20+ pegmatites identified to date, ranging from 5m to 30m wide and up to 200m long until appearing to go under cover. These areas have been sampled and results are still pending. Terrain conducted a lithium focused field trip attended but lithium experts during March. The report and additional samples have been submitted and are currently pending.
- **Wild-viper** WA gold exploration Project 100% owned which incorporates the strategic land holding known as Wilson Patch (WP). Wild-viper tenement package is strategically located and surrounds Red5 Ltd Great Western Project (GW) as well as being adjacent to Northern Stars (ASX: NST) Bundarra gold deposits. Terrain conducted a site field trip during the quarter with samples being taken and submitted from several areas for gold and other minerals.
- **Calytrix Exploration Project** Base metals and gold Exploration project, first pass filed exploration program was conducted and a new model is currently being explored over some of the areas. Samples have been re submitted to test for the presence of rear earth elements.
- **Project Review** Terrain Minerals continues to investigate potential projects across various commodities including Gold, Copper, Nickel, and other industrial minerals, REE and the platinoids groups of metals in Australia and in other jurisdictions around the world.

#### **Authority**

This announcement has been authorised for release by the Board of Director of Terrain Minerals Limited.

#### **Related Party Transactions**

In accordance with ASX Listing Rule 5.3.5, payments to related parties of the Company and their associated during the quarter totalled \$69,000. Terrain advises that this relates to Executive Director salaries and entitlements and Non-Executive Director fees. Please refer to the Remuneration Report in the Annual Report for further details on Director remuneration.

#### **Competent Person Statement:**

The information in this report that relates to Exploration Results are based on information compiled by Mr. B. Bell, who is a Member of the Australian Institute of Geoscientists and is a consultant retained by Terrain Minerals Ltd. Mr Bell is a shareholder and options holder of Terrain Minerals Ltd. Mr Bell has sufficient experience which is relevant to the style of mineralisation and type of deposit under consideration and to the activity which he is undertaking to qualify as a Competent Person as defined in the 2012 Edition of the 'Australasian Code for Reporting of Exploration Results, Mineral Resources and Ore Reserves'. Mr. Bell consents to the inclusion in the report of the matters based on his information in the form and context in which it appears.

#### **ASX Listing Rule 14.3**

In accordance with ASX Listing Rule 14.3 and its Constitution, the Company advises that valid nominations for the position of director remain open throughout the year.

#### **Compliance Statement:**

The Company notes that within the announcement all the information is referenced directly to the relevant original ASX market releases of that technical data.

Terrain would like to confirm to readers that it is not aware of any new information or data that materially affects the information included in the relevant market announcement and, in the case of the estimates of mineral resources, that all material assumptions and technical parameters underpinning the estimates in the relevant market announcement continue to apply and have not materially changed.

#### **Disclaimer:**

Information included in this release constitutes forward looking statements. Often, but not always, forward looking statements can generally be identified by the use of forward looking words such as "may", "will", "expect", "intend", "plan", "estimate", "anticipate", "continue" and "guidance" or other similar words, and may include, without limitation, statements regarding plans, strategies and objectives of management, anticipated production or construction commencement dates and expected costs or production outputs.

Forward looking statements inherently involve known and unknown risks, uncertainties and other factors that may cause the company's actual results, performance and achievements to differ materially from any future results, performance or achievements. Relevant factors may include, but are not limited to, changes in commodity prices, foreign exchange fluctuations and general economic conditions, increased costs and demand for production inputs, the speculative nature of exploration and project development, including the risks of obtaining necessary licences and permits and diminishing quantities or grades of reserves, political and social risks, changes to the regulatory framework within which the company operates or may in the future operate environmental conditions including extreme weather conditions, staffing and litigation

Forward looking statements are based on the company and its management's assumptions made in good faith relating to the financial, market, regulatory and other relevant environments that exist and effect the company's business operations in the future. Readers are cautioned not to place undue reliance on forward looking statements.

Forward looking statements are only current and relevant for the date of issue. Subject to any continuing obligations under applicable law or any relevant stock exchange listing rules, in providing this information the company does not undertake any obligation to publicly update or revise any of the forward-looking statements or advise of any change in events, conditions or circumstances on which such statement is based.

## Appendix 5B

# Mining exploration entity or oil and gas exploration entity quarterly cash flow report

#### Name of entity

Terrain Minerals Limited				
ABN	Quarter ended ("current quarter")			
45 116 153 514	31 March 2023			

Consolidated statement of cash flows		Current quarter \$A'000	Year to date (9 months) \$A'000
1.	Cash flows from operating activities		
1.1	Receipts from customers		
1.2	Payments for		
	(a) exploration & evaluation	(247)	(629)
	(b) staff costs	(69)	(207)
	(c) administration and corporate costs	(81)	(286)
1.3	Dividends received (see note 3)	-	-
1.4	Interest received	1	4
1.5	Interest and other costs of finance paid	-	-
1.6	Income taxes paid	-	-
1.7	Government grants and tax incentives	-	-
1.8	Other - Net GST	36	44
1.9	Net cash from / (used in) operating activities	(360)	(1,074)

2.	Cash flows from investing activities	
2.1	Payments to acquire or for:	
	(a) entities	-
	(b) tenements	-
	(c) property, plant and equipment	-
	(d) exploration & evaluation	-
	(e) investments	-
	(f) other non-current assets	-
2.2	Proceeds from the disposal of:	
	(a) entities	-
	(b) tenements	<u>-</u>

ASX Listing Rules Appendix 5B (17/07/20)

Consolidated statement of cash flows		Current quarter \$A'000	Year to date (9 months) \$A'000
	(c) property, plant and equipment	-	-
	(d) investments net sale of Red 5 shares	-	101
	(e) other non-current assets	-	-
2.3	Cash flows from loans to other entities	-	-
2.4	Dividends received (see note 3)	-	-
2.5	Other	-	-
2.6	Net cash from / (used in) investing activities	-	101

3.	Cash flows from financing activities		
3.1	Proceeds from issues of equity securities (excluding convertible debt securities)	1,066	1,866
3.2	Proceeds from issue of convertible debt securities	-	-
3.3	Proceeds from exercise of options	-	-
3.4	Transaction costs related to issues of equity securities or convertible debt securities	(63)	(115)
3.5	Proceeds from borrowings	-	-
3.6	Repayment of borrowings	-	-
3.7	Transaction costs related to loans and borrowings	-	-
3.8	Dividends paid	-	-
3.9	Other (provide details if material)	-	-
3.10	Net cash from / (used in) financing activities	1.003	1,751

4.	Net increase / (decrease) in cash and cash equivalents for the period		
4.1	Cash and cash equivalents at beginning of period	1,220	1,085
4.2	Net cash from / (used in) operating activities (item 1.9 above)	(360)	(1,074)
4.3	Net cash from / (used in) investing activities (item 2.6 above)	-	101
4.4	Net cash from / (used in) financing activities (item 3.10 above)	1,003	1,751
4.5	Effect of movement in exchange rates on cash held	-	-
4.6	Cash and cash equivalents at end of period	1,863	1,863

Page 2

5.	Reconciliation of cash and cash equivalents at the end of the quarter (as shown in the consolidated statement of cash flows) to the related items in the accounts	Current quarter \$A'000	Previous quarter \$A'000
5.1	Bank balances	1,863	1,220
5.2	Call deposits	-	-
5.3	Bank overdrafts	-	-
5.4	Other (provide details)	-	-
5.5	Cash and cash equivalents at end of quarter (should equal item 4.6 above)	1,863	1,220

6.	Payments to related parties of the entity and their associates	Current quarter \$A'000
6.1	Aggregate amount of payments to related parties and their associates included in item 1	69
6.2	Aggregate amount of payments to related parties and their associates included in item 2	-
Note: if any amounts are shown in items 6.1 or 6.2, your quarterly activity report must include a description of, and an explanation for, such payments.		

7.	Financing facilities  Note: the term "facility" includes all forms of financing arrangements available to the entity.  Add notes as necessary for an understanding of the sources of finance available to the entity.	Total facility amount at quarter end \$A'000	Amount drawn at quarter end \$A'000
7.1	Loan facilities		
7.2	Credit standby arrangements		
7.3	Other (please specify)		
7.4	Total financing facilities		
7.5	Unused financing facilities available at qua	arter end	
7.6	Include in the box below a description of each facility above, including the lender, interest rate, maturity date and whether it is secured or unsecured. If any additional financing facilities have been entered into or are proposed to be entered into after quarter end, include a note providing details of those facilities as well.		

8.	Estim	nated cash available for future operating activities	\$A'000
8.1	Net cash from / (used in) operating activities (item 1.9)		(360)
8.2	(Payments for exploration & evaluation classified as investing activities) (item 2.1(d))		-
8.3	Total r	relevant outgoings (item 8.1 + item 8.2)	(360)
8.4	Cash	and cash equivalents at quarter end (item 4.6)	1,863
8.5	Unuse	ed finance facilities available at quarter end (item 7.5)	-
8.6	Total a	available funding (item 8.4 + item 8.5)	1,863
8.7	Estim item 8	ated quarters of funding available (item 8.6 divided by 8.3)	5.18
		the entity has reported positive relevant outgoings (ie a net cash inflow) in item 8. ise, a figure for the estimated quarters of funding available must be included in ite	
8.8	If item 8.7 is less than 2 quarters, please provide answers to the following questions:		
	8.8.1 Does the entity expect that it will continue to have the current level of net operating cash flows for the time being and, if not, why not?		
	Answe	er: N/A	
	8.8.2	Has the entity taken any steps, or does it propose to take any steps to fund its operations and, if so, what are those steps and believe that they will be successful?	
	Answe	er: N/A	
	8.8.3	Does the entity expect to be able to continue its operations and objectives and, if so, on what basis?	d to meet its business
	Answe	er: Yes	

Note: where item 8.7 is less than 2 quarters, all of questions 8.8.1, 8.8.2 and 8.8.3 above must be answered.

## Schedule of Exploration Tenements held as at 31 March 2023 - Listing Rule 5.3.3 **Interests in Mining Tenements**

Project/Tenements	Location	Held at end of quarter	Acquired during the quarter	Disposed during the quarter
Wild Viper E37/1214	Western Australia	100%		
Smokebush E59/2435 E59/2482 E59/2274 E59/2234 P59/2125 P59/2126 P59/2127 P59/2128 E59/2700	Western Australia	100%		
P59/2275*  Calytrix E59/2692 E59/2694 E59/2744 E59/2745 E59/2730*	Western Australia	100%		
Lort River E63/2207 E63/2208 E63/2209	Western Australia	100%		
Mukka E70/6352* E70/6380* E70/6381* E70/6382* E70/6383* E70/6384* E77/3043*	Western Australia	100%		

<sup>\*</sup> Application pending

Farm-in Agreements / Tenements	Location	Held at end of quarter	Acquired during the quarter	Disposed during the quarter
Wilson Patch P37/8521	Western Australia	100% with royalty		

#### **Compliance statement**

- This statement has been prepared in accordance with accounting standards and policies which comply with Listing Rule 19.11A.
- 2 This statement gives a true and fair view of the matters disclosed.

Date:	6 April 2023
Authorised by:	
	Board of Directors

#### **Notes**

- 1. This quarterly cash flow report and the accompanying activity report provide a basis for informing the market about the entity's activities for the past quarter, how they have been financed and the effect this has had on its cash position. An entity that wishes to disclose additional information over and above the minimum required under the Listing Rules is encouraged to do so.
- If this quarterly cash flow report has been prepared in accordance with Australian Accounting Standards, the definitions in, and provisions of, AASB 6: Exploration for and Evaluation of Mineral Resources and AASB 107: Statement of Cash Flows apply to this report. If this quarterly cash flow report has been prepared in accordance with other accounting standards agreed by ASX pursuant to Listing Rule 19.11A, the corresponding equivalent standards apply to this report.
- 3. Dividends received may be classified either as cash flows from operating activities or cash flows from investing activities, depending on the accounting policy of the entity.
- 4. If this report has been authorised for release to the market by your board of directors, you can insert here: "By the board". If it has been authorised for release to the market by a committee of your board of directors, you can insert here: "By the [name of board committee eg Audit and Risk Committee]". If it has been authorised for release to the market by a disclosure committee, you can insert here: "By the Disclosure Committee".
- 5. If this report has been authorised for release to the market by your board of directors and you wish to hold yourself out as complying with recommendation 4.2 of the ASX Corporate Governance Council's *Corporate Governance Principles and Recommendations*, the board should have received a declaration from its CEO and CFO that, in their opinion, the financial records of the entity have been properly maintained, that this report complies with the appropriate accounting standards and gives a true and fair view of the cash flows of the entity, and that their opinion has been formed on the basis of a sound system of risk management and internal control which is operating effectively.